

REDEVELOPMENT OF FORMER ST MARY'S CHURCH PROPERTIES





REDEVELOPMENT OF FORMER ST MARY'S CHURCH PROPERTIES

ConarroeNorth Front and Rear Elevations





1/A212 - ConarroeNorth Rear Elevation Rendered 3/16" = 1'-0" 1/A212 ConarroeNorth Rear Elevation Rendered 3/16" = 1'-0"



1/A211 ConarroeNorth
East Elevation
Rendered

Rendered
3/16" = 1'-0"

Printed 2/20/2017



REDEVELOPMENT OF FORMER ST MARY'S CHURCH PROPERTIES



1/A214 Longitudinal Section at Center Plaza Rendered

3/16" = 1'-0"

CDR-27



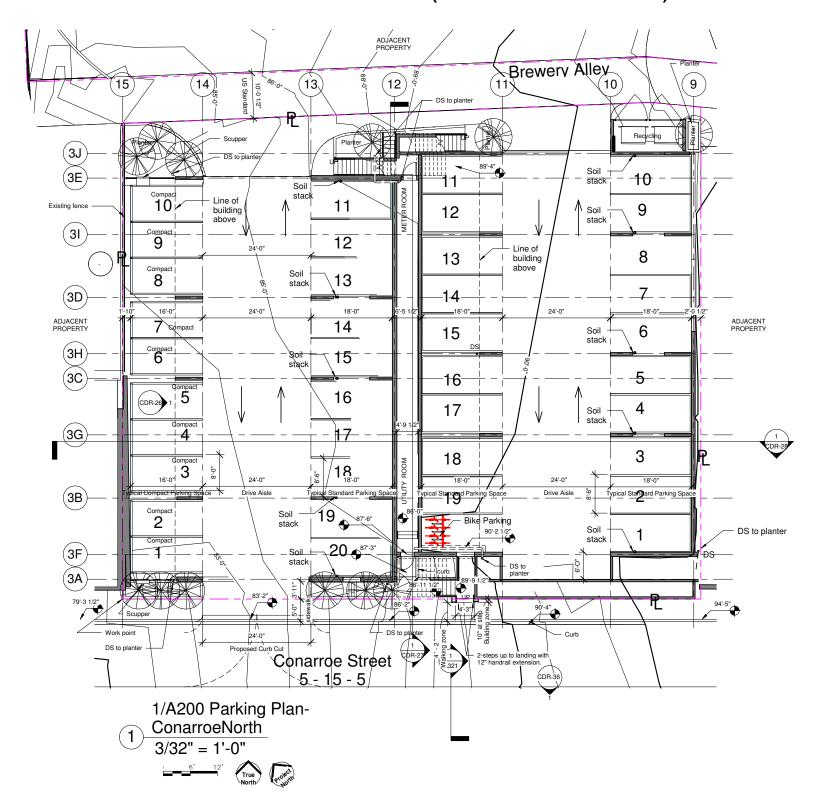
1/A221 Section through ConarroeNorth Rendered

Rendered
3/16" = 1'-0"

Printed 2/20/2017

CT CAMPBELL THOMAS & CO.
&C ARCHITECTS

156-166 Conarroe St. (ConarroeNorth)

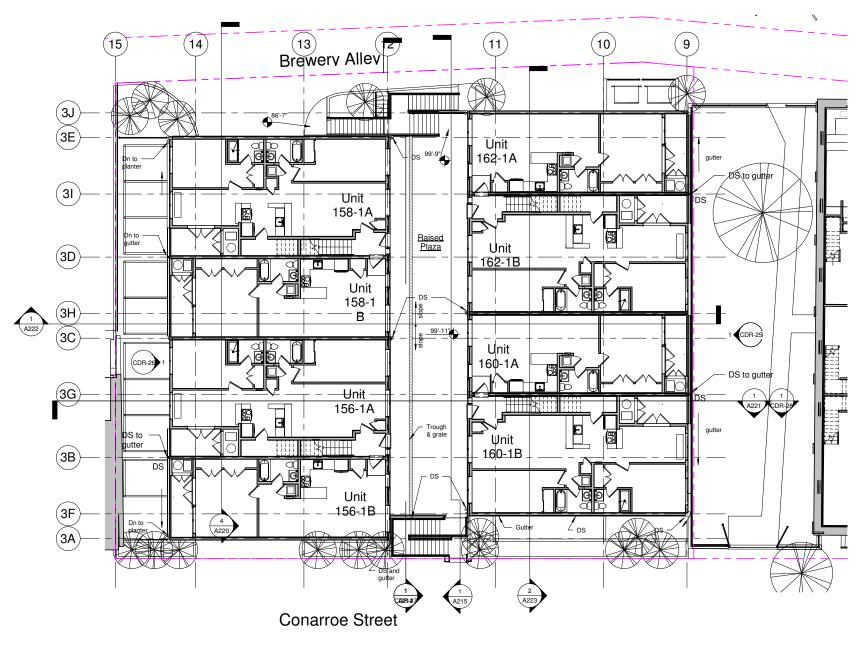


A200 Series ConarroeNorth



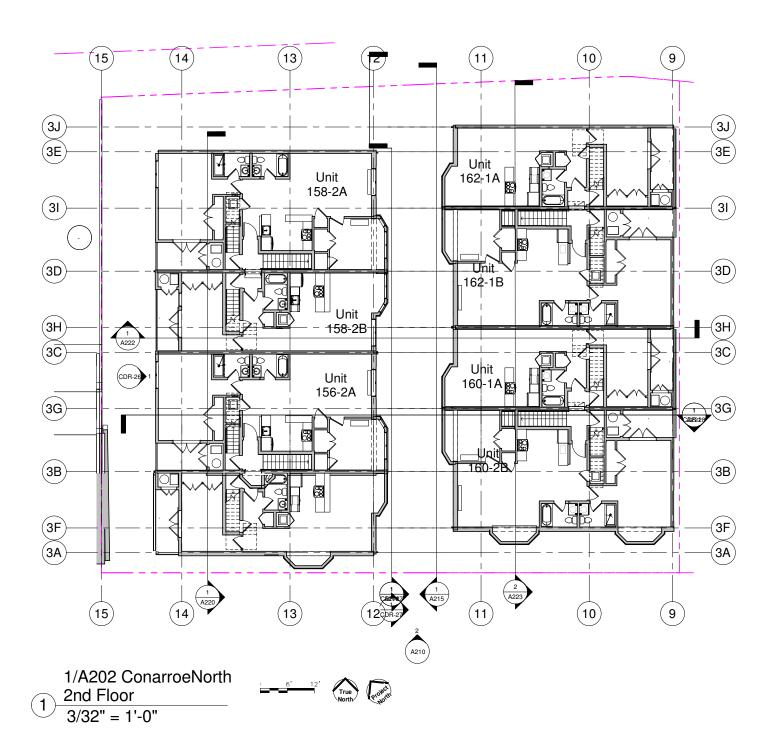
CDR-29

SEE A600 SERIES DRAWINGS FOR BUILDING DETAILS



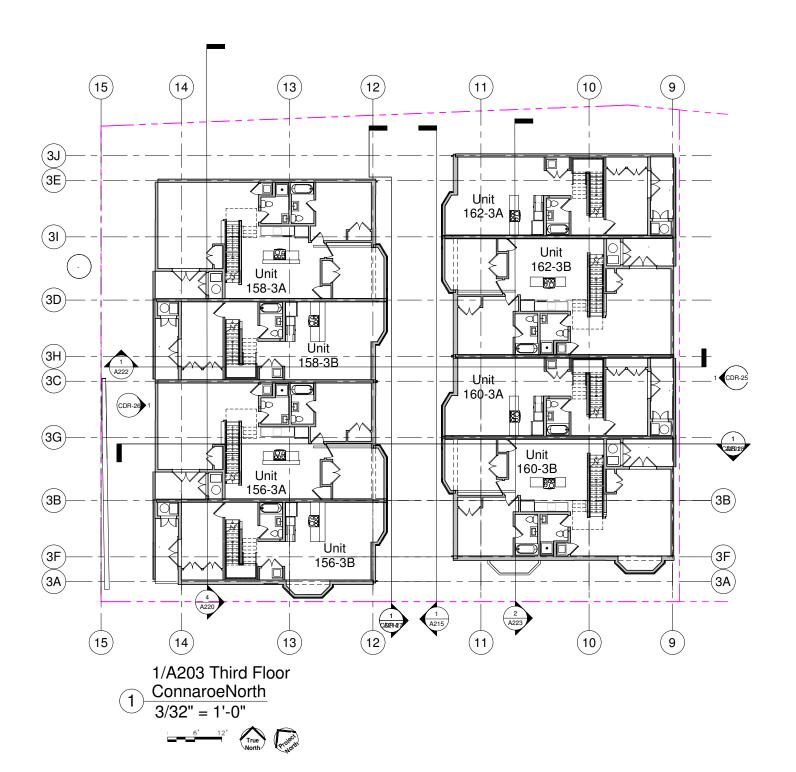
12' True Roote Project

1/A201 - 01 2 ConarroeNorth 1st Floor 3/32" = 1'-0"



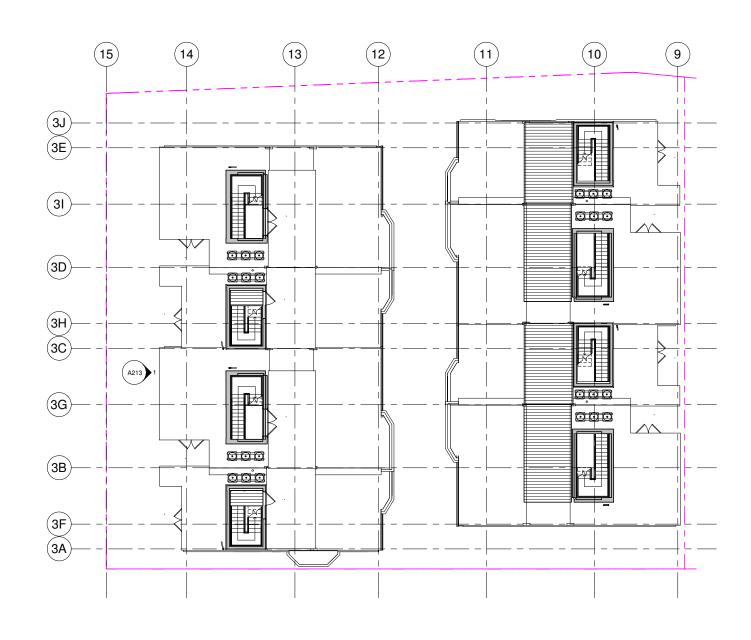
SEE A600 SERIES DRAWINGS FOR BUILDING DETAILS

CDR-31



SEE A600 SERIES DRAWINGS FOR BUILDING DETAILS

SEE A600 SERIES DRAWINGS FOR BUILDING DETAILS







ConarroeNorth and
Church Yard





REDEVELOPMENT OF FORMER ST MARY'S CHURCH PROPERTIES



Looking down Conarroe toward Conarroe South



ConarroeNorth

Looking Up Grand
Stairs



Looking from grand stair toward Church walkway

Looking Down Conarroe toward North and South sides as well as back toward Carson